





BELAGALI ANALYSIS REPORT

Comment by Admin

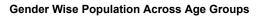
There is no comment posted by admin.

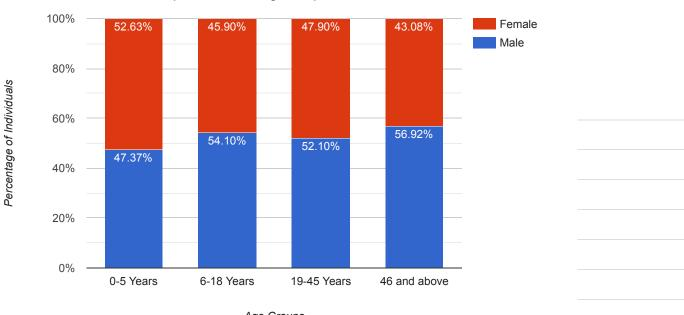
1. Demographic Profile

Total Household	60
Total Population	312
Gender Ratio	880 Females per 1000 Males
Average Members per Family	5

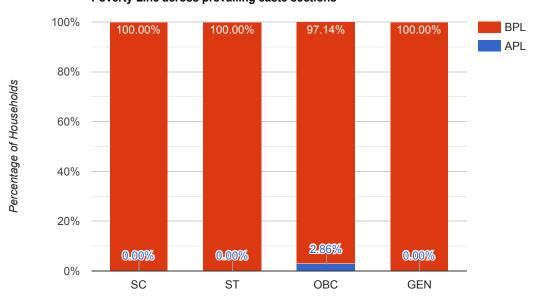
1.1 Gender Wise Population Across Age Groups

Age	0-5 Years	6-18 Years	19-45 Years	46 and Above	Total
Male	9	33	87	37	166
Female	10	28	80	28	146





Poverty Line across prevailing caste sections

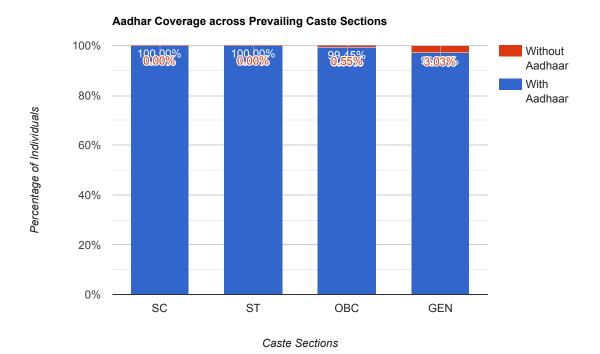


Caste Sections

1.3 Aadhaar Coverage Across Prevailing Caste Section

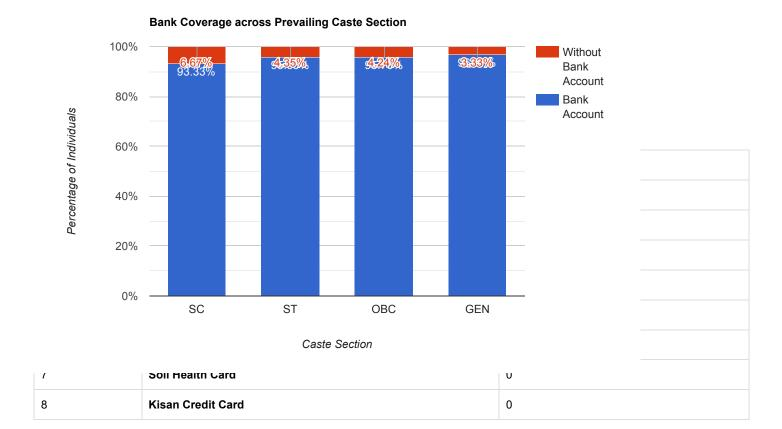
Caste Section	With Aadhar	Without Aadhar	Total
sc	38	0	38
ST	27	0	27
ОВС	180	1	181
GEN	64	2	66

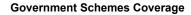
Total	309	3	312	

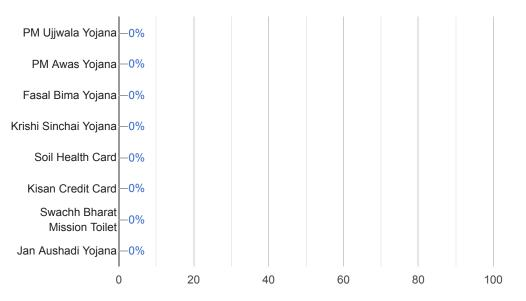


1.4 Bank Coverage Across Prevailing Caste Section

Caste Section	With Bank Account	Without Bank Account	Total
sc	28	2	30
ST	22	1	23
ОВС	158	7	165
GEN	58	2	60
Total	266	12	278





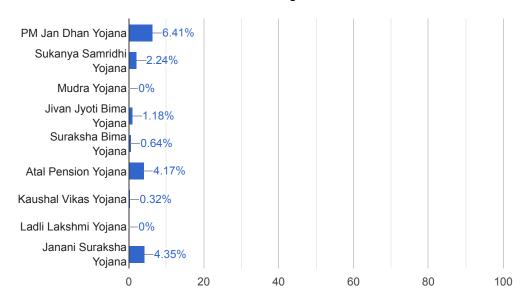


Percentage of Households

S. No.	Name	Benificiary Individuals
1	PM Jan Dhan Yojana	20

2	Sukanya Samridhi Yojana	7
3	Mudra Yojana	0
4	Jivan Jyoti Bima Yojana	2
5	Suraksha Bima Yojana	2
6	Atal Pension Yojana	13
7	Kaushal Vikas Yojana	1
8	Ladli Lakshmi Yojana	0
9	Janani Suraksha Yojana	2

Government Schemes Coverage



Percentage of Individuals

1.6 Migration Scenario

Category	Total population in village	Total number of migrants to city
sc	38	0
ST	27	0
OBC	181	0
GEN	66	0
Total	312	0

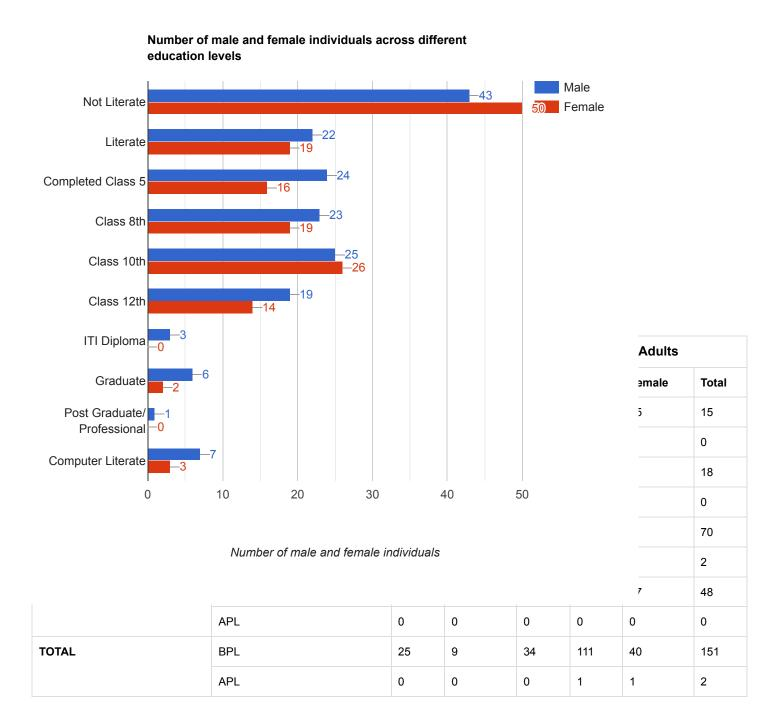
Migration Percentage across Caste Sections

Perticulars	Village Data
Literacy Rate male	74.10
Literacy rate female	65.75
Total Literacy rate	70.19
Total Number of primary Schools Govt. or Distance (Km) if located outside village	1
Total Number of primary Schools Private or Distance (Km) if located outside village	0 km
Total Number of middle Schools Govt. or Distance (Km) if located outside village	1
Total Number of middle Schools Private or Distance (Km) if located outside village	0 km
Total number of secondary Schools Govt. or Distance (Km) if located outside village	0 km
Total number of secondary Schools Private or Distance (Km) if located outside village	0 km
Total number of ITI/Diploma institutes or Distance (Km) if located outside village: Govt	0 km
Total number of ITI/Diploma institutes or Distance (Km) if located outside village: Private	0 km
Total number of colleges or Distance(Km) if located outside village: Govt.	0 km

Total number of colleges or Distance(Km) if located outside village: Private	0 km
Anganwadi availability	yes
Percentage of male students enrolled in schools	71.43
Percentage of female students enrolled in schools	57.58
Number of primary schools per thousand population	1
Average distance to nearest school (km)	0
Ratio of boys to girls having school education	28:23
Ratio of boys to girls having college education	10:2

2.2 Number of male and female individuals across different education levels

Education Level	Male	Female
Not Literate	43	50
Literate	22	19
Completed Class 5th	24	16
Class 8th	23	19
Class 10th	25	26
Class 12th	19	14
ITI Diploma	3	0
Graduate	6	2
Post Graduate/Professional	1	0
Computer Literate	7	3



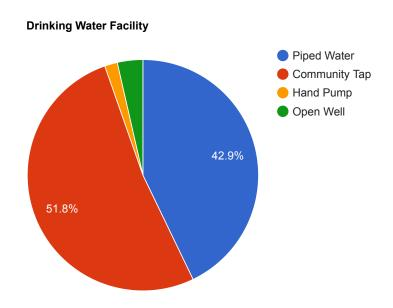
2.4 Health

Particulars	Village Data
Primary Health centres	1
Number of primary health centres per thousand population	3.21
Civil Hospital	no

Major Health Problem	PH,

2.5 Drinkage Water Facility

Availability of Drinking Water	Village Data
Piped Water	48
Community Tap	58
Hand Pump	2
Open Well	4
Other Resource	

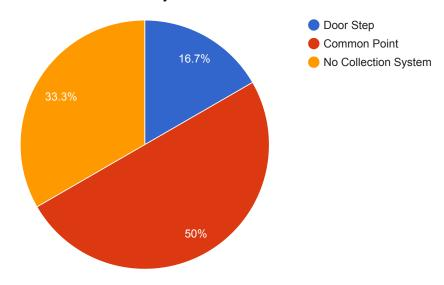


2.6. Drainage Facility and Sanitation

2.6.1. Household Waste Collection System

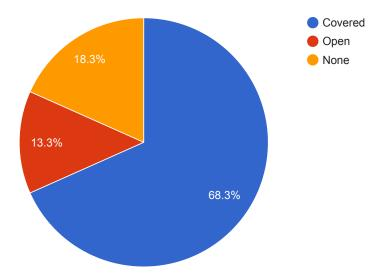
Household Waste Collection System	Village Data
Door Step	10
Common Point	30
No Collection System	20





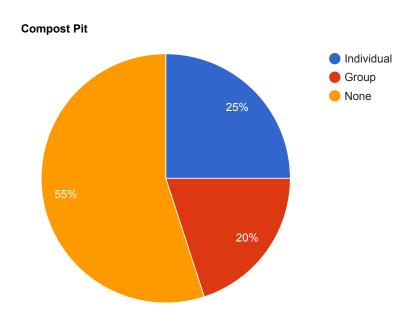
Covered	41
Open	8
None	11

Drainage Linked to Households



2.6.3. Compost Pit

Compost Pit	Village Data
Individual	15
Group	12
None	33

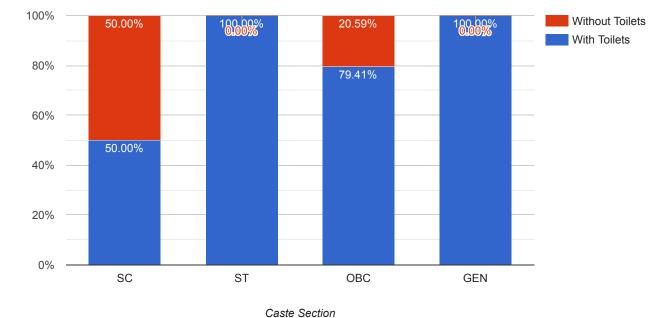


2.6.4. Households with and without toilets across different prevailing caste section in village

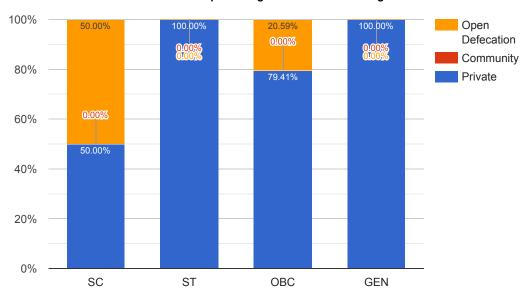
Caste Section	With Toilet	Without Toilet	Total
SC	3	3	6
ST	6	0	6
OBC	27	7	34
GEN	14	0	14

Percentage of Households





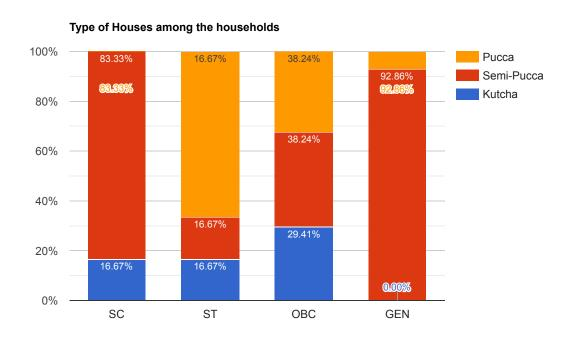
Use of toilets across different prevailing caste section in village



2.7. Type of Houses among the households

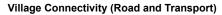
Caste Section	Kutcha	Semi-Pucca	Pucca	Homeless
SC	1	5	0	0
ST	1	1	4	0

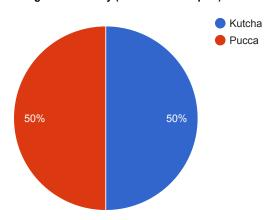
OBC	10	13	11	0	
GEN	0	13	1	0	



2.8. Village Connectivity (Road and Transport)

Distance of the Village from the nearest Highway/Major Dist. Road (in km)	10		
Is the village connected to the above by a pacca road?	yes		
If yes, details of the Approach Road/Connecting Road			
i) Length of the Road (in km)	02	ii) Year of construction	2017
iii) Scheme under which constructed	MNREGA	iv) Present Status (complete/incomplete)	Complete
Length of internal roads (inside village/hamlets)	02	02	4
What is the mode of transport available?			
Frequency of the available mode of transport		Frequent	





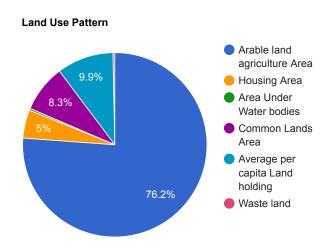
Village Infrastructure / Basics Amenities / Services	Located in Village (Yes/No)	Nos.	Distance KM, If located outside
Banks/ ATM	no	0	0
SHG's	yes	22	0
NGOs	no	0	0
Post Office	yes	1	0
Gas agencies	yes	1	0
Electricity Office	no	0	0
Petrol Pumps in village	no	0	0
KisanSewa Kendra	no	0	0
KrishiMandi	no	0	0
Fare Price Shop	yes	1	0
Milk Cooperative/Collection Centre	yes	1	0
Railway Station	no	0	0
Bus Stop	yes	2	0
Veterinary Care Centre	yes	1	0
Sports Facility/Grounds	no	0	0
Number of common sanitation complexes	no	0	0

3. LAND AND AGRICULTURE RESOURCES

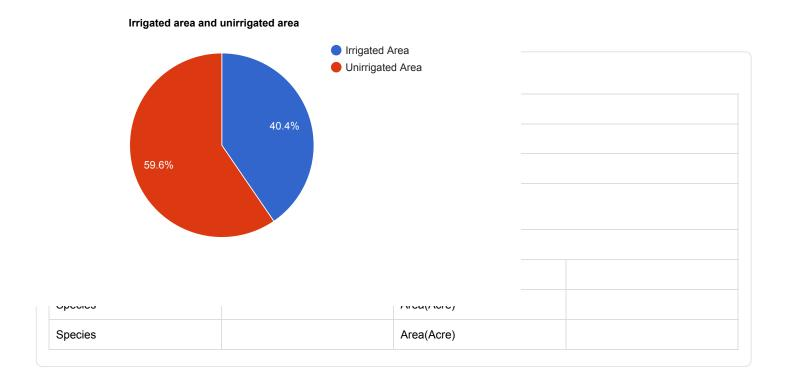
3.1. Land Use Pattern

3.1. Land Use Pattern

Arable land agriculture Area(Acres)	230
Forest Area (Acre)	0
Housing/Abadi Area(Acres)	15
Area Under Water bodies(Acres)	1
Common Lands Area(Acres)	25
Average per capita Land holding (Acre)	30
Waste land(Acres)	1



Irrigated area and unirrigated area of total cultivable area



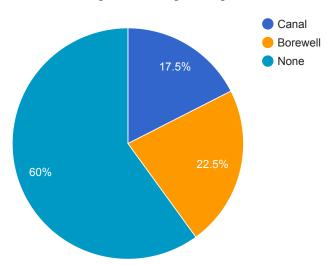
Forest & Horticultural Profile

3.3. Source Wise Irrigation Coverage among then households

Particulars	Village Data
Canal	7
Tank	0
River	0
Borewell	9
Others	0

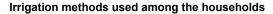
None	24	

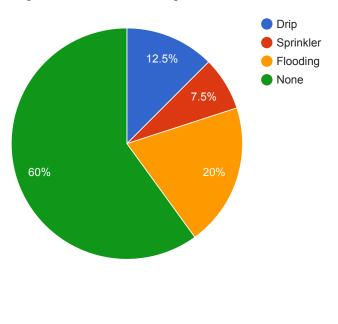




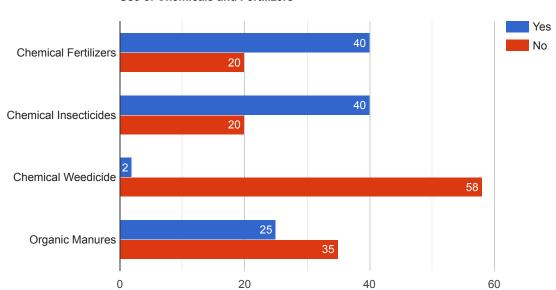
3.4. Irrigation methods used among the households

Particulars	Village Data
Drip	5
Sprinkler	3
Flooding	8
None	24





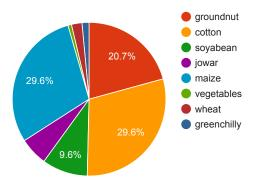
Use of Chemicals and Fertilizers

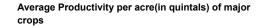


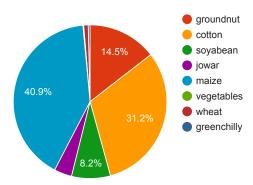
3.6. Agricultural Produce

3.6.1. Percentage cropped area of major crops

Percentage cropped area of major crops





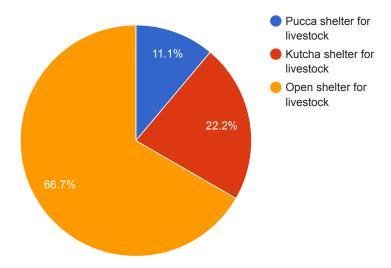


4. LIVESTOCK ASSETS

4.1. Cattle population, productivity, shelter and waste

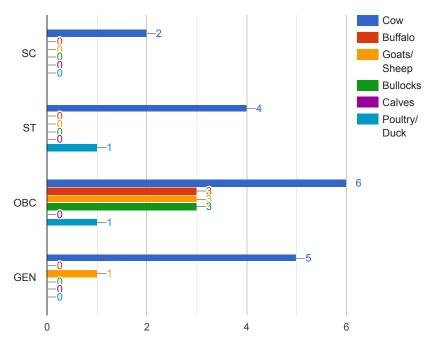
Particulars	Village Data
Total No. of Livestock	29
Pucca shelter for livestock	2
Kutcha shelter for livestock	4
Open shelter for livestock	12
Average daily production of milk(Litres)	59
Total animal waste/cow dung(Kg) per day	180

Cattle population, productivity, shelter and waste



						0
						1
OBC	6	3	3	3	0	1
GEN	5	0	1	0	0	0

Cattle wise population per household among various



Cattle wise population per household

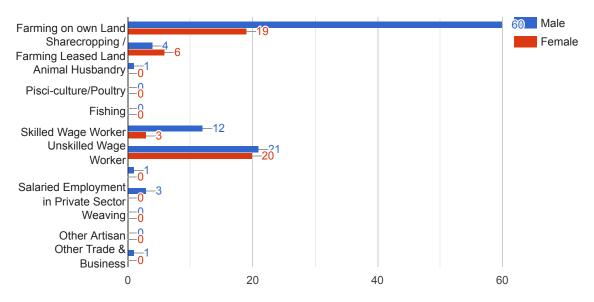
Poultry/Duck

5. LIVELIHOOD ECONOMICS

5.1. Occupation Pattern

Caste Section	CowBuffalo		
	Male	Female	
Farming on own Land	60	19	
Sharecropping /Farming Leased Land	4	6	
Animal Husbandry	1	0	
Pisci-culture/Poultry	0	0	
Fishing	0	0	
Skilled Wage Worker	12	3	
Unskilled Wage Worker	21	20	
Salaried Employment in Government	1	0	
Salaried Employment in Private Sector	3	0	
Weaving	0	0	
Other Artisan	0	0	
Other Trade & Business	1	0	

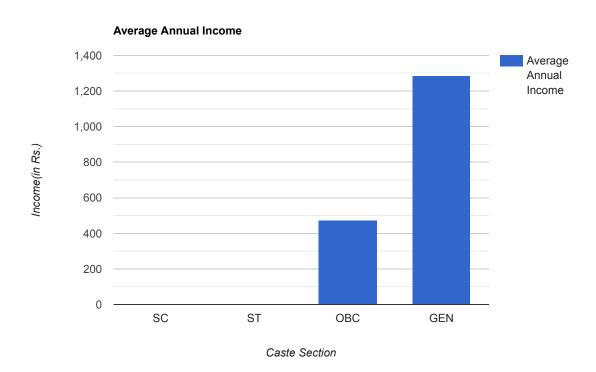
Occupation Pattern



Number of Individuals

5.2. Average annual income per family across prevailing caste category

Caste Section	Average Annual Income
SC	0
ST	0
OBC	471
GEN	1286

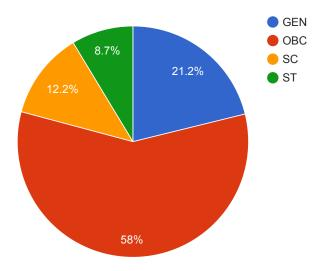


6. SOURCE OF ENERGY AND POWER

6.1.1. General Information

Caste Section	Registered Electricity Connection to Households	
sc	38	
ST	27	
ОВС	181	
GEN	66	
Total	312	

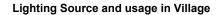
Lighting Source and usage in Village

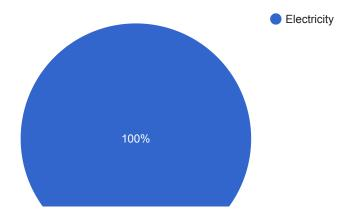


Total Electric Load of common village facilities : 8.03(kW)

6.1.3. Lighting Source and usage in Village

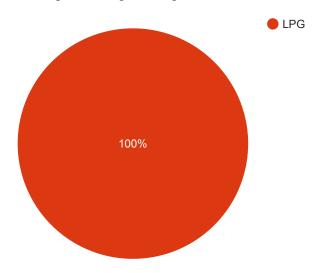
Lighting Source	Households (nos.)
Electricity	60
Kerosene	0
Solar_Power	0
Other	0







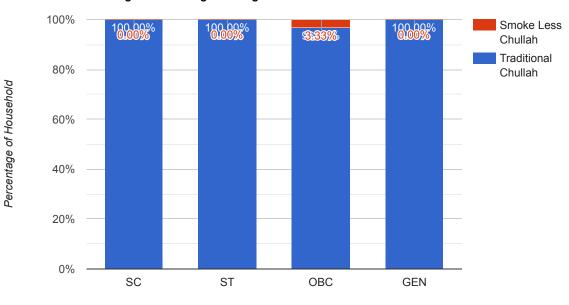
Cooking Fuels Usage in Village



6.1.5. Cooking Chullah Usage in village

Caste Section	Traditional Chullah	Smoke Less Chullah
SC	6	0
ST	6	0
OBC	29	1
GEN	12	0

Cooking Chullah Usage in village



Caste Section